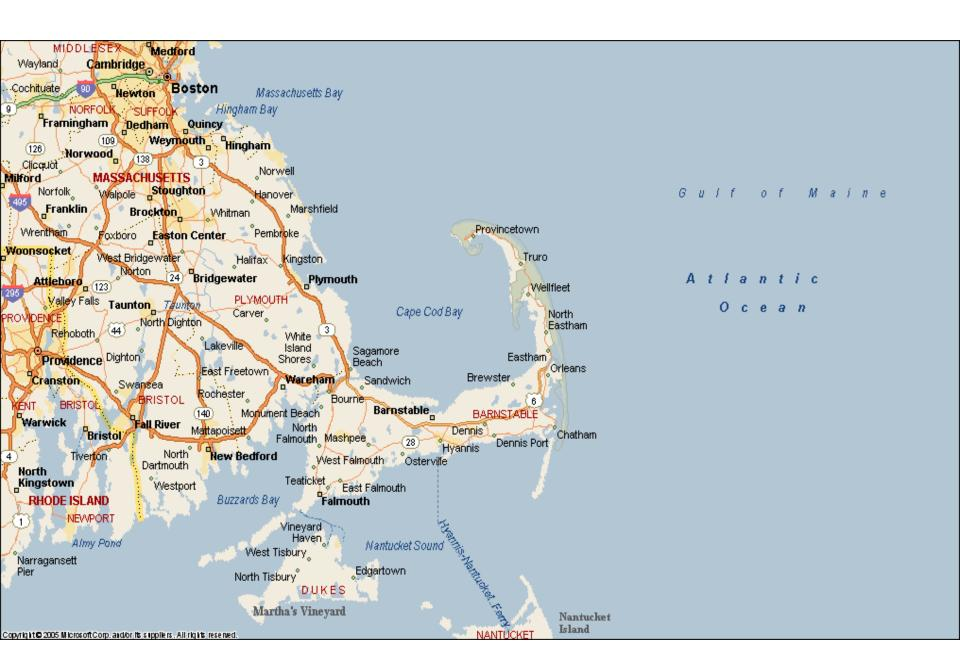
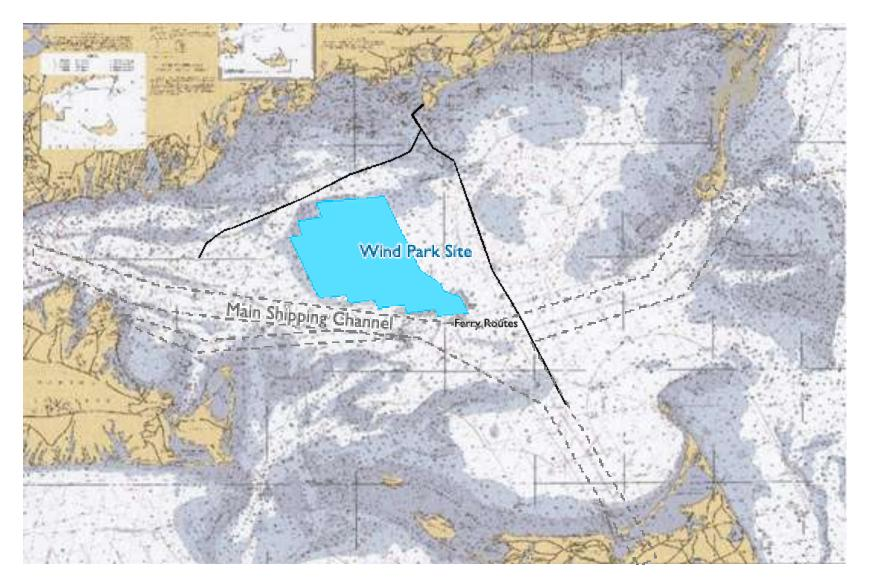
Marine Spatial Planning & Traditional Navigation Users by

Captain Charles "Greg" Gifford, Port Captain Nantucket Steamship Authority May 6, 2010



Proposed Wind Park – Shipping Lanes – Ferry Routes

(Positions Approximate)



Simulated view from Craigville Beach

DEST HUBBLE I HERE IN N- T HERE & ANTONIO

PROPOSED VIEW

Local New Yorker artist and illustrator Bob Staake made the cover of the popular magazine with a design that includes offshore wind turbines under tack by a whale-riding, lancewielding Pilgrim.



Massachusetts Ocean Management Plan

IN PAR O

Volume 1

Management and Administration



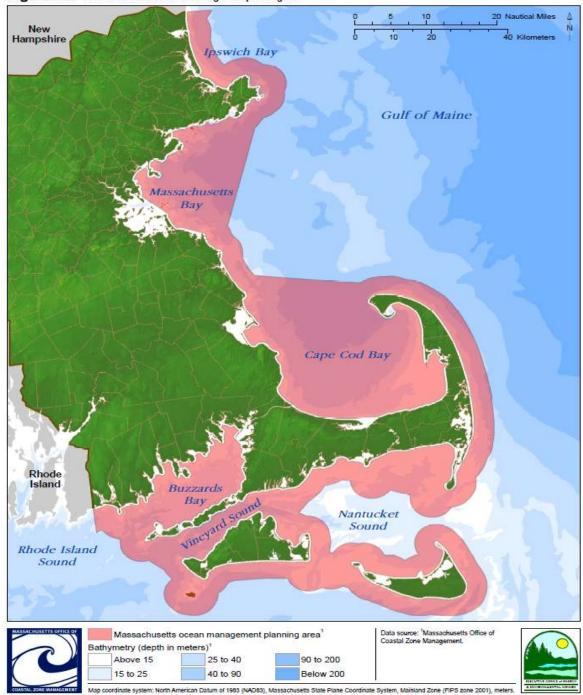


Figure 1.1 The Massachusetts ocean management planning area

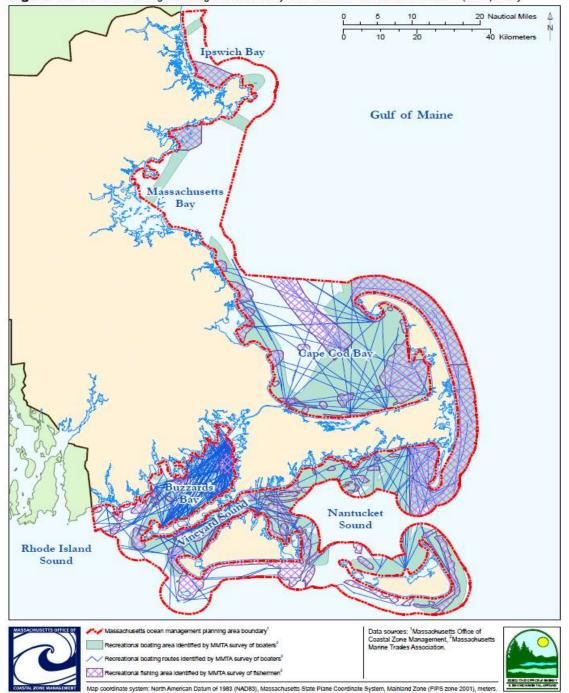


Figure 6.3 Recreational boating and fishing areas identified by a Massachusetts Marine Trades Association (MMTA) survey

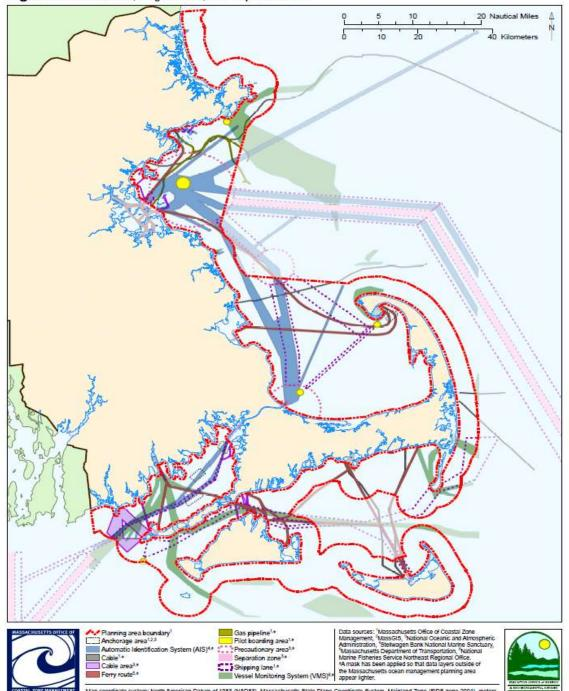


Figure 6.5 Infrastructure, navigation lanes, and transportation routes

Map coordinate system: North American Datum of 1983 (NAD83), Massachusetts State Plane Coordinate System, Mainland Zone (FIPS zone 2001), meters.

